Asbestos Minerals Sites – Initial Screening

Conducted by North Carolina Division of Waste Management, in cooperation with US EPA Region IV and North Carolina Division of Public Health, Health Hazards Control Unit

A. SITE INFORMATION NC-45							
Historical Name	Unnamed Prospect (Corbin Knob 7.5' Quadrangle) 35.131N -83.287W						
Latitude / Longitude							
State, County, nearest City/Town	North Carolina, Macon, Franklin						
Site Type	Mine <u>x</u> Pro		spect Occurrence				
Mineral reported	chrysotile		crocidolite	tremo	olite	"Asbestos"	
Willieral Teported	amosite	anthophyllite		actinolite		reported	
B. INFORMATION	Murdock and Hunter (1946, plate 13). USGS 7.5' Topo Maps: Corbin						
SOURCES	Knob (7/1/87). USGS Orthophotoquad for Corbin Knob (4-3-95). Jackson						
(include publication date) Co. NCDOT road map (2005):							
	http://www.ncdot.o	ncdot.org/it/gis/DataDist/GISCountyMap_TIFs.html.					

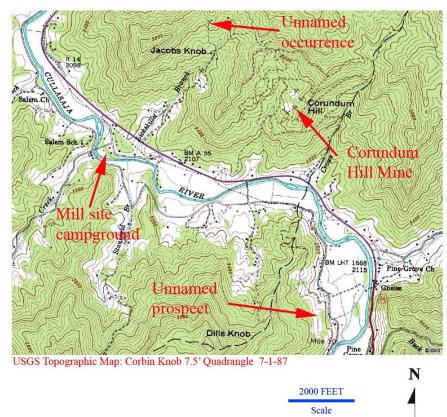
C. SITE AND AREA RECONNAISANCE		Date of Site				
		Reconnaisa	nce	11/9/05		
1. Was the site located and a site						
visit completed?	<u>x</u> Yes No, site could not be located					
	(Please attach a topographic map print showing the site)			showing the site)		
2. Is the site property developed and						
in use of any kind?	<u>x</u> Yes	s N	lo, site is wood	ed / undeveloped		
3. Land use on site (check all that	<u>x</u> Res	sidential	Commercia	l Industrial		
apply)	Recreational (golf course, park, etc.)					
	Construction or clearing in progress					
	Oth	er (please des	scribe below)			
4. Are there large areas of bare soil	Yes	(Please o	lescribe below)			
visible on the property?	<u>x</u> No					
5. Are there residences, apartments,	?Ye	s]	No			
stores or businesses, or day care						
facilities on the site, or within 200	Please note which, and describe the item and its location					
feet of it?	(relative to the site) below.					
6. Where is the nearest residence,	<u>x</u> N/A (addressed at 5 above)					
place of business, or place frequented						
by local residents located, in relation	(Place and distance/direction to site)					
to the site?						


7. Are any physical barriers present (fences, gates) that prevent access?	Yes <u>x</u> 1	No				
(, , , , , , , , , , , , , , , , , , ,	Description No bar	riers seen.				
D. ADDITIONAL INFORMATION (Indicate by letter and number which topic the information supports)						
A. Murdock and Hunter (1946) report the presence of "asbestos" in this area just west of the community of Gneiss. The specific type of asbestos was not given.						
C1- C5. The road near the prospect site was driven. The actual occurrence site was not visited. Land use in the area is farming and low density residential. At least one residence may be near the reported occurrence site as indicated by photo inspection. No large areas of bare soil were noted.						

Directions to Prospect:

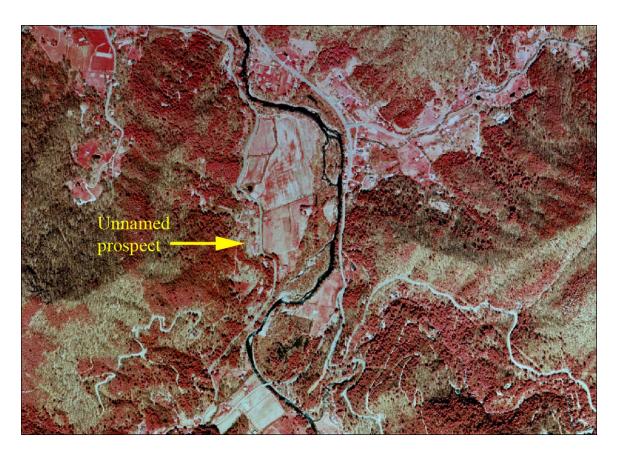
The prospect is located 0.4 mile west-southwest of the community of Gneiss. Travel 0.3 mile south of Gneiss and take a right onto SR 1679 (Peeks Creek Road). Travel 0.7 mile and turn right onto SR 1672 (River Road). Travel 0.7 mile on River Road and the prospect from this point is about 400 feet west of the road.

Unnamed Prospect Macon County





USGS Orthophotoquad: Corbin Knob 7.5' Quadrangle 4-3-95



Color IR orthophoto of the Unnamed prospect area.

